REVIVE MORE LANES, SAFER TRAVEL

PUBLIC

Ivy Tech / October 4, 2023



// PRESENTERS



Mindy Peterson

Public Involvement Director, Parsons



John La Blonde Deputy Project Manager, Parsons







// AGENDA

- 1. Public Hearing Overview
- 2. Project Overview
- 3. Anticipated Improvements
- 4. Next Steps
- 5. Public Comments







PUBLIC HEARING OVERVIEW



// PUBLIC HEARING AND FORMAL COMMENTS

- Sign up to share formal comments.
- Verbal comment period follows the presentation.
- Speakers will be called in the order they signed up.
- Comments are limited to 3 minutes.
- Time warning will be provided.















// FORMAL COMMENT PERIOD

Comment Period Ends October 19

- Several ways to provide comments
- Tonight's comment period is only one opportunity.
- All comments are considered equally; regardless of comment channel.
- Final environmental document will address comments received.













// FORMAL COMMENT PERIOD

Comment Channels

- Verbal comments tonight
- Written comments
- Placed in comment box tonight

- By mail after hearing
- By email after hearing
- Call INDOT customer service

Comments must be submitted by October 19, 2023, to be included in the public hearing record.







PROJECT OVERVIEW



// PROJECT AREA









// AN OVERVIEW

- Revive I-70 will improve I-70 in Wayne County.
- Revive I-70 is expected to reduce congestion, improve traffic flow, and improve safety.
- Stretches from west of Cambridge City to the IN/OH state line.







// PROJECT OVERVIEW

- Added travel lanes, bridge improvements and interchange improvements are expected.
- Improvements are planned for 41 bridges in the project area.
- Pavement replacement and drainage improvements are expected.
- Existing lighting, signage, guardrail and barriers will be updated.













// THE BIG PICTURE

- The project is in the environmental and design stage.
- The Project Team is coordinating with local, state and federal officials.
- Input from the public is an important part of developing the project.
- Construction duration will depend on construction phasing and future funding.





















ANTICIPATED IMPROVEMENTS



// PROJECT DELIVERY









// PROJECT DELIVERY

Contract 1



- Eastern portion of the project area Extends from west of US 35 to the Ohio state line About eight miles long
 - Expected to let in early 2024
 Construction expected to begin by late 2024
 - Added travel lanes, interchange modifications and pavement replacement

Contract 2



Contract 3



- Western portion of the project area
- Extends from west of SR 1 to west of Centerville
- Nearly nine miles long
- Expected to let in fall 2024

Center portion of the project area

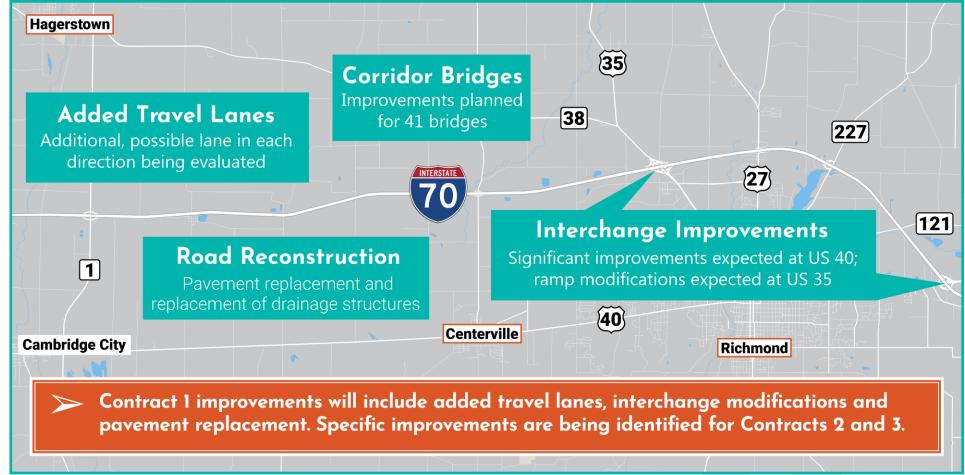
- Extends from west of Centerville to US 35
- Nearly four miles long
- Expected to let in 2026 or 2027







// ANTICIPATED IMPROVEMENTS

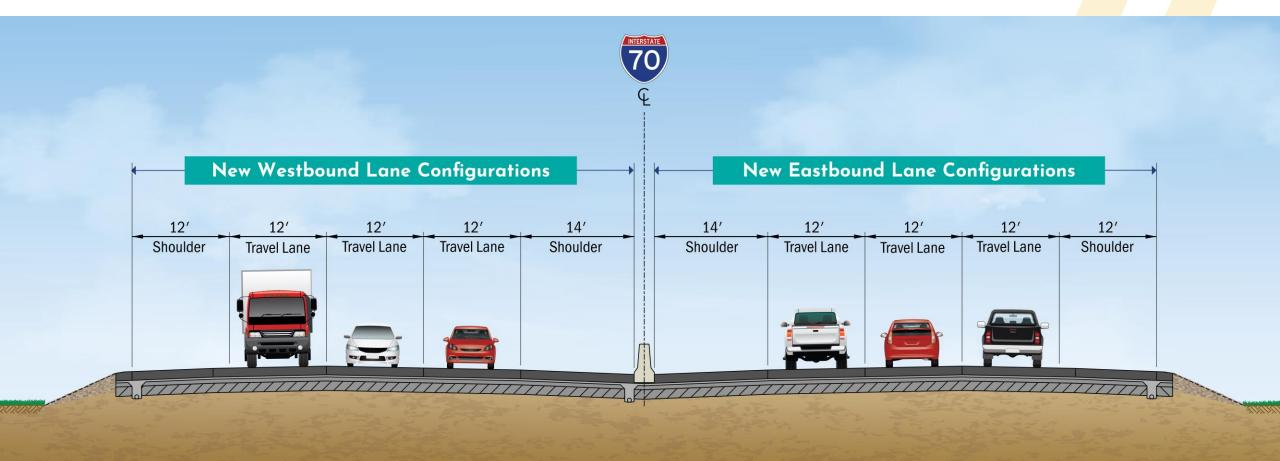








// ADDED TRAVEL LANES







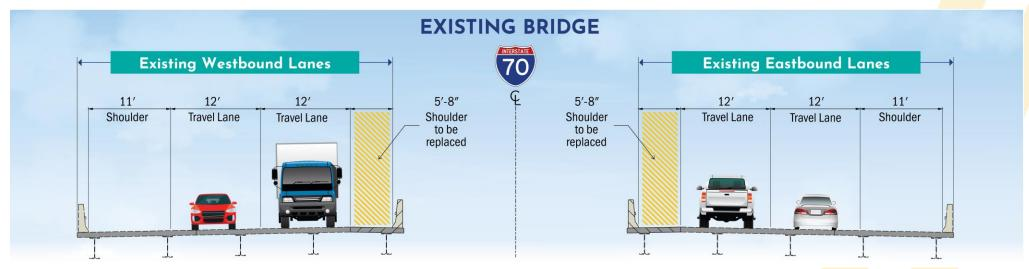
// ADDED TRAVEL LANES

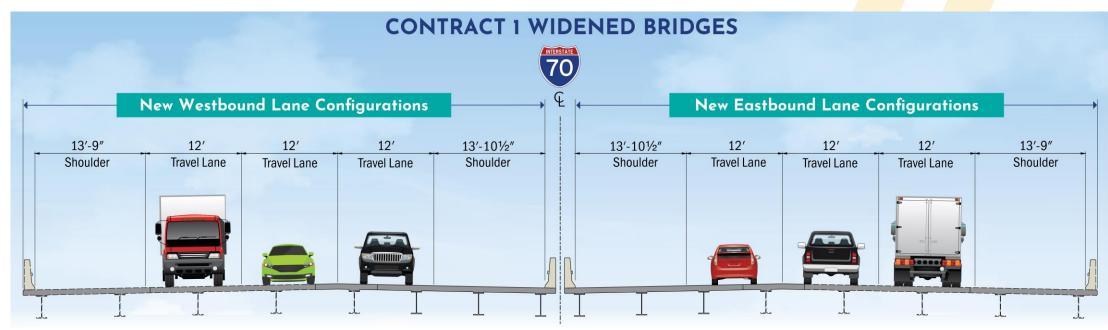
- Contract 1 improvements include added travel lanes.
- Added capacity includes a third lane in each direction.
- Widening work will happen to the inside of existing lanes.
- Contract 2 and 3 improvements are being identified.





// BRIDGE IMPROVEMENTS





// BRIDGE IMPROVEMENTS

- Improvements are planned for 41 bridges in the project area.
- Widening is planned for 36 bridges carrying 1-70 traffic.
- Widening to accommodate three lanes of future traffic.
- Widening will be to the inside/median side.





// BRIDGE IMPROVEMENTS

By the Numbers

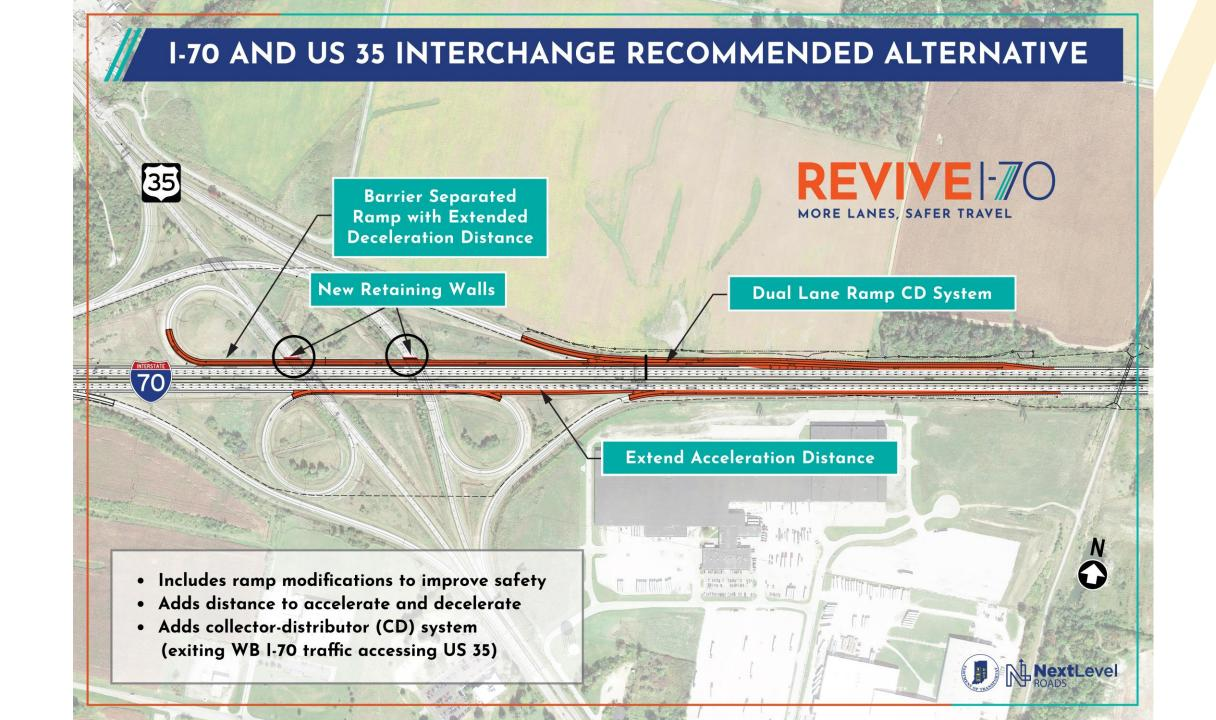
- 8 bridge replacements
- 15 major rehabilitations
- 14 deck overlays
- 4 bridges, preventive maintenance

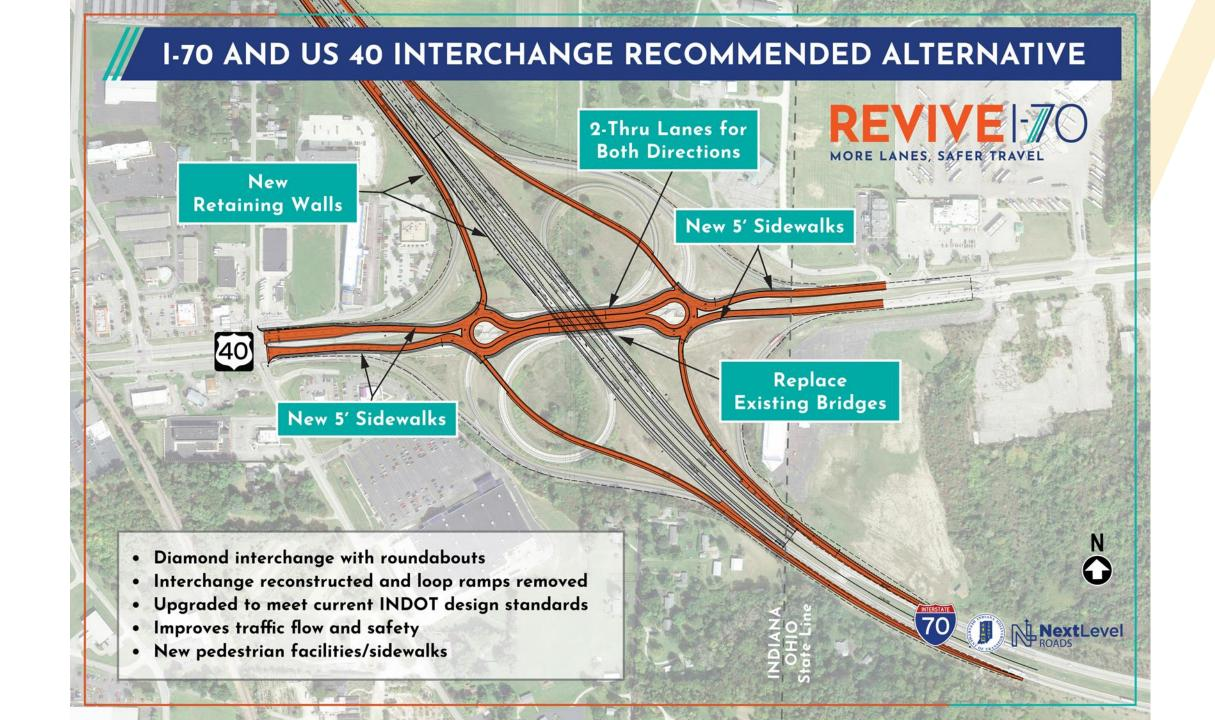












// ADDITIONAL IMPROVEMENTS

- Improved lighting
- Improved signage
- Pavement replacement
- Drainage improvements
- Guardrail/barrier systems upgraded







// MAINTENANCE OF TRAFFIC (MOT)

- Two lanes maintained in each direction during peak travel times.
- Short-term ramp road closures will occur as necessary.
- Detours possible with modifications to the I-70/US 40 interchange.

Cardinal Greenway Trail

- The Cardinal Greenway Trail will require a full closure of approximately 180 days to complete adjacent work. A detour will not be provided.
- Access to the trail north and south of the closed section will be available at existing trailheads.





// THINGS TO KNOW

- Widening will happen mostly to the inside, utilizing the grass median.
- Most of the work will occur in the existing right-of-way.
- Construction is expected to start in late 2024.
- Two lanes of I-70 will be open in each direction during peak travel times during construction.















WHAT TOEXPECT



// WHAT TO EXPECT



2022

2023



2024



2022-2023: Environmental and preliminary design work













// FOLLOW OUR PROGRESS

- Revive 70.com
- Text "INDOT REVIVEI70" to 468311
- Sign up for email updates on website
- Social Media
 - Facebook: Revive 1-70
 - Twitter: @Revive170









// DRAFT DOCUMENT FOR REVIEW

The environmental documentation and preliminary design information is available to view at the following locations:

- Morris-Reeves Library | 80th N 6th Street, Richmond, IN
- Richmond Municipal Building | 50 N 5th Street, Richmond, IN
- Centerville Municipal Building | 204 E Main Street, Centerville, IN
- Cambridge City Building | 127 N Foote Street, Cambridge, IN
- INDOT Subdistrict | 1241 IN-1, Cambridge, IN
- Online at Revivel70.com/ProjectDocuments

Copies of project documents mailed upon request by contacting INDOT Customer Service at 855-INDOT4U (463-6848).

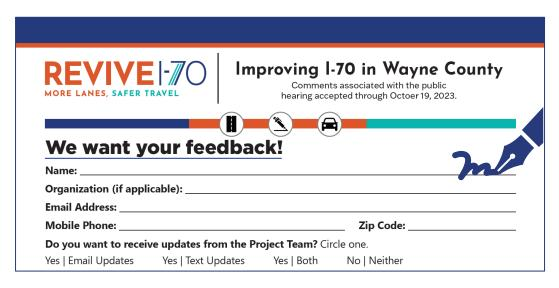






// QUESTIONS AND COMMENTS

Share Your Feedback





www.INDOT4U.com



855-INDOT4U (468-6848)

- Share verbal comments tonight
- Complete paper comment form tonight
- Share feedback at on our website

- Upload scanned copy at Revivel70.com
- Email after the hearing
- Call INDOT customer service







// PUBLIC HEARING

- Several ways to provide comments.
- Tonight's formal comment period is only one opportunity.
- Verbal comment period begins now.
- Speakers will be called in the order they signed up.
- Comments are limited to 3 minutes; time warning will be provided.















PUBLIC COMMENTS



REVIVE MORE LANES, SAFER TRAVEL

THANK YOU

